# **Glenorchy flooding** Update for GCA, 2<sup>nd</sup> July 2020



Gavin Palmer - General Manager Operations Jean-Luc Payan - Manager Natural Hazards Michelle Mifflin - Manager Engineering Tim van Woerden - Natural Hazards Analyst Scott Liddell - Senior Field Officer



# HEAD OF LAKE WAKATIPU HAZARDS STRATEGY

#### **Project Objective**

To provide a framework to actively manage risks associated with natural hazards for the resilience of the area located at the Head of Lake Wakatipu, including Glenorchy and Kinloch.

Project involving ORC, QLDC, DOC and Kai Tahu

## Work to Date

- Project planning
- Hazards data compilation and review
- Initial risk assessment
- Review of 2019-2020 hazard issues (Kinloch Road, Glenorchy flooding)

www.orc.govt.nz

River morphology technical study (in progress)



1220000 1240000 6 Dart Vallev Rees Vallev Routeburn Head of Lake Wakatipu oiect area Kinloch Glenorchy Greenstone 1240000 1220000

## GLENORCHY FLOODING 4<sup>th</sup> February 2020

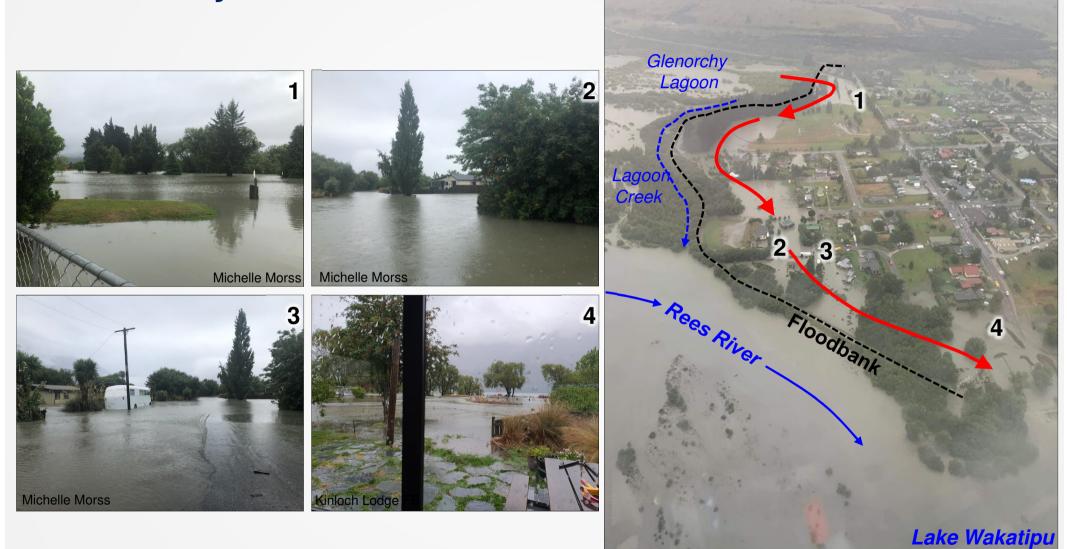


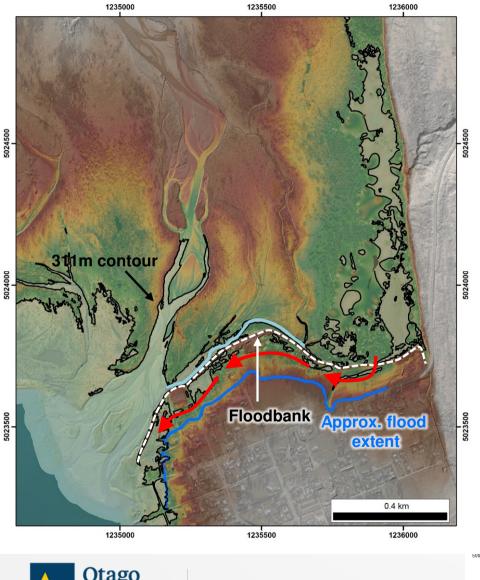
Photo: Luke Hunter



www.orc.govt.nz

\*Note photos are not necessarily at flood peak

# **CONTRIBUTING FACTORS**

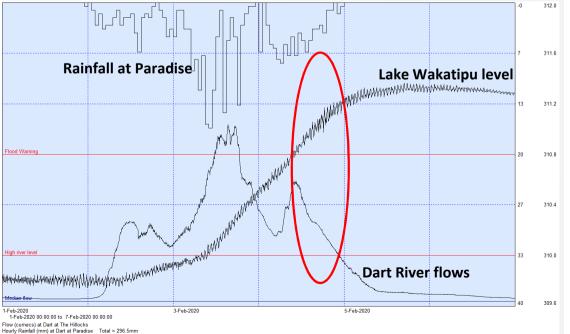


www.orc.govt.nz



1. Widespread, heavy rainfall

- ~300 mm total at Paradise
- (Nov 1999 was 341 mm at Hillocks)
- 2. High, sustained, river flows
  - Dart to ~1800 cumecs\*, equal highest since 1996
- 3. Feb 4<sup>th</sup> flow peak coinciding with elevated lake levels
  - backwater effect on river flow



\* Rees River flows are not gauged

# **ORC POST-FLOODING ACTIONS**

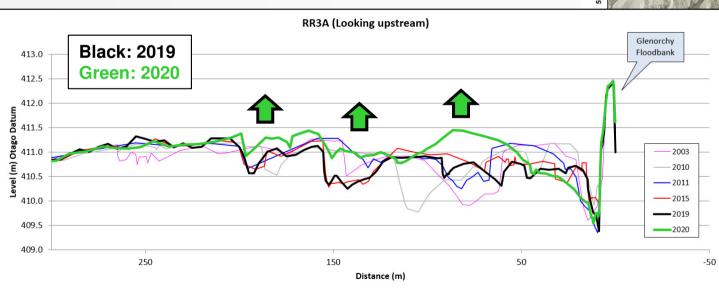
Action	Purpose	Status
<b>1.</b> Re-survey of lower Rees River cross sections	Assess geomorphic change to river/delta since previous surveys.	Completed
<b>2.</b> Field inspection at Rees delta & floodbank	Assess bank erosion & floodbank stability at Rees delta	Initial assessment completed, scope of follow-up study discussed with consultants. In collaboration with QLDC
<b>4.</b> Site inspections at Lagoon Creek and lower Rees River	Review and assess if vegetation growth is an issue for flood hazard	Completed by ORC/DOC staff
<b>5.</b> Review of possible short-term river management options	Review immediate river management works which may provide benefits for flood hazards	Initial assessments completed, and quotes received for preferred options

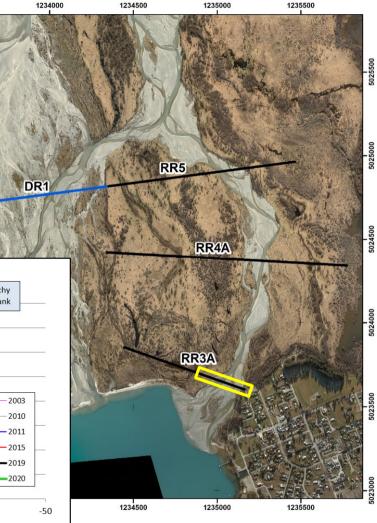


## **REES RIVER SURVEYS**

#### Changes 2019-2020

- DR1: 35-40cm degradation
- **RR4A and RR5:** no change (still within 15cm of 2019 bed level)
- **RR3A:** 25-30cm aggradation





1233500

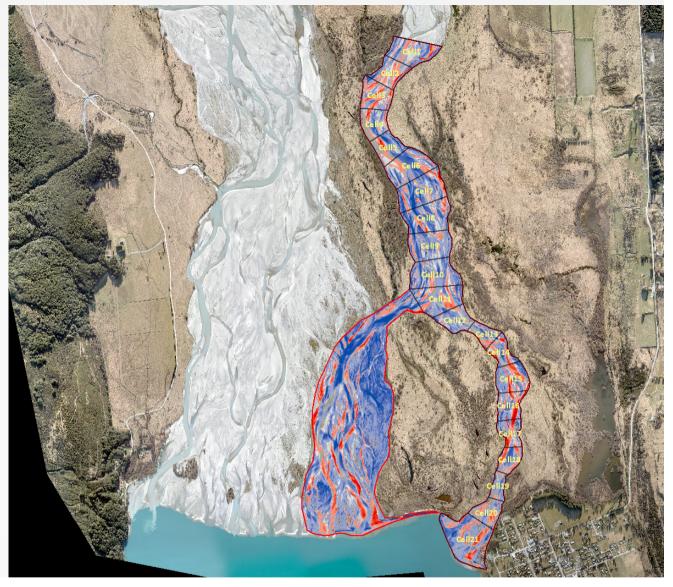
5025500

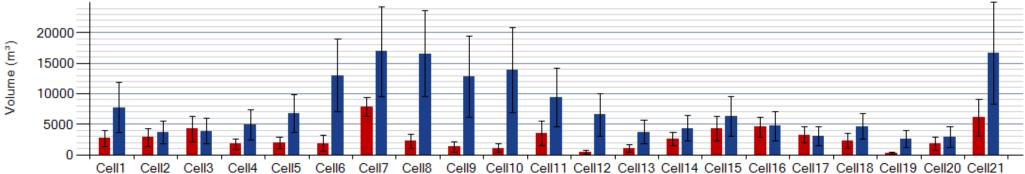
5025000



## REES RIVER BED LEVEL CHANGE – 2011-2019

Blue = sedimentation Red = erosion





Sub Reach

# **INITIAL INSPECTION**

## **Initial Assessment**

- Review of Rees River erosion and geotechnical issues at floodbank.
- Identified erosion, undermining and scarp formation on river-side of floodbank

### **Proposed Follow-up**

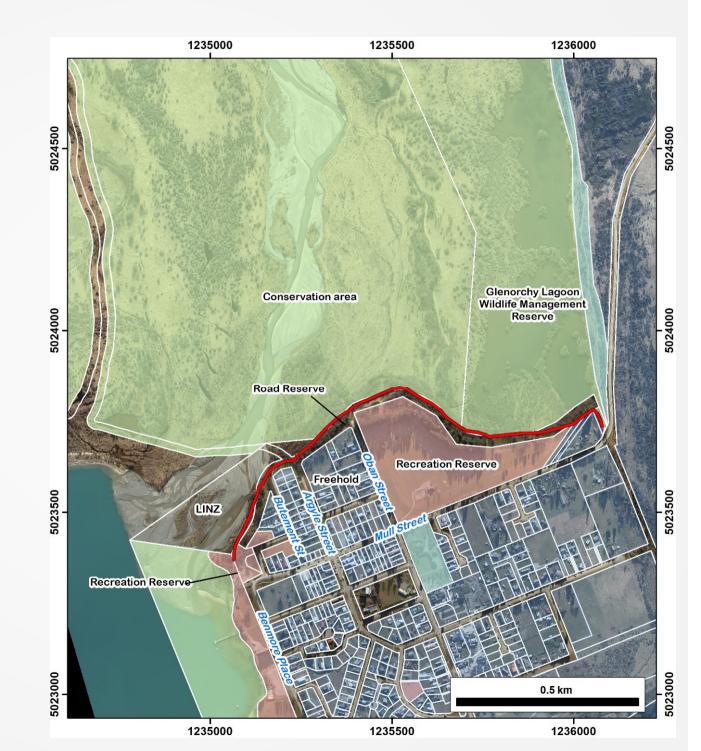
- Recommendations for bank protection/erosion control
- Evaluate potential for sudden floodbank failure, and possible consequences
- Recommendations for ongoing monitoring of this structure's integrity



Headscarps forming at over steep bank downstream of the Lagoon stream confluence



#### LAND OWNERSHIP

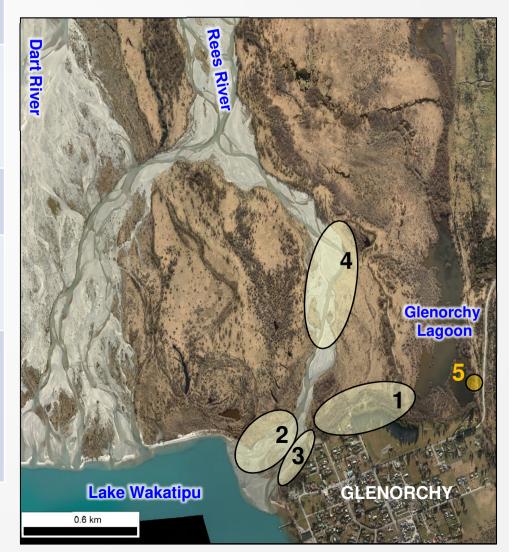




## **PROPOSED SHORT-TERM OPTIONS -RIVER MANAGEMENT & MONITORING**

#### **Description Proposed scope**

<b>1.</b> Vegetation management	Vegetation clearance at/alongside Lagoon Creek
<b>2.</b> Channel works at Rees delta & creek confluence	Deepen true right delta channel to reduce flows against floodbank and at Lagoon Creek confluence
<b>3.</b> Glenorchy floodbank	Bank protection/erosion repair at floodbank
<b>4.</b> Rees River channel works	Work in Rees channel to potentially reduce overland flows to lagoon
<b>5.</b> Telemetered monitoring of lagoon water levels	Provide near real-time monitoring for flood warning, and increase understanding of lagoon behaviour



Otago Regional Council 70 Stafford Street Private Bag 1954 Dunedin

Phone:03 474-0827Free:0800 474 082Fax:03 477-9837

